



See More Online

KFB: Key Facts For Buyers

A Guide to This Property & the Local Area

Friday 11th October 2024



THE QUARTERDECK, STRAND STREET, PLYMOUTH, PL1

Lang Town & Country

6 The Broadway Plymstock Plymouth PL9 7AU 01752 456000

Natalie@langtownandcountry.com www.langtownandcountry.com









Property **Overview**









Property

Type: Flat / Maisonette

Bedrooms:

Floor Area: $678 \text{ ft}^2 / 63 \text{ m}^2$

Plot Area: 0.49 acres Year Built: 1996

Council Tax: Band C **Annual Estimate:** £1,969 **Title Number:** DN376538

Leasehold Tenure: Start Date: 15/02/1996 **End Date:** 01/01/2188

199 years from 1 January 1989 **Lease Term:**

Term Remaining: 163 years

Local Area

Local Authority: Conservation Area:

Flood Risk:

Rivers & Seas

Surface Water

City of plymouth Stonehouse Peninsula

High

Low

Estimated Broadband Speeds

(Standard - Superfast - Ultrafast)

13

147

mb/s

mb/s

mb/s







Mobile Coverage:

(based on calls indoors)















Satellite/Fibre TV Availability:

















Strand Street, PL1	Energy rating
	C

Valid until 14.04.2029				
Score	Energy rating	Current	Potential	
92+	A			
81-91	В			
69-80	C	74 C	74 C	
55-68	D			
39-54	E			
21-38	F			
1-20	G			

Property

EPC - Additional Data



Additional EPC Data

Property Type: Flat

Build Form: End-Terrace

Transaction Type: Rental (private)

Energy Tariff: Dual

Main Fuel: Electricity (not community)

Main Gas: No

Floor Level: 1st

Flat Top Storey: No

Top Storey: 0

Glazing Type: Double glazing, unknown install date

Previous Extension: 0

Open Fireplace: 0

Ventilation: Natural

Walls: Granite or whinstone, as built, insulated (assumed)

Walls Energy: Good

Roof: (another dwelling above)

Main Heating: Electric storage heaters

Main Heating

Automatic charge control **Controls:**

Electric immersion, off-peak **Hot Water System:**

Hot Water Energy

Efficiency:

Average

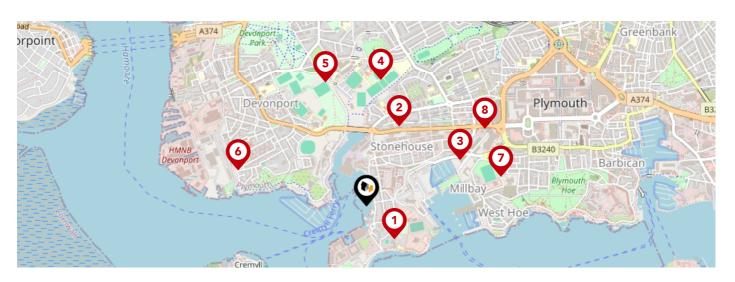
Low energy lighting in 50% of fixed outlets Lighting:

Floors: (another dwelling below)

Total Floor Area: 63 m^2

Area **Schools**

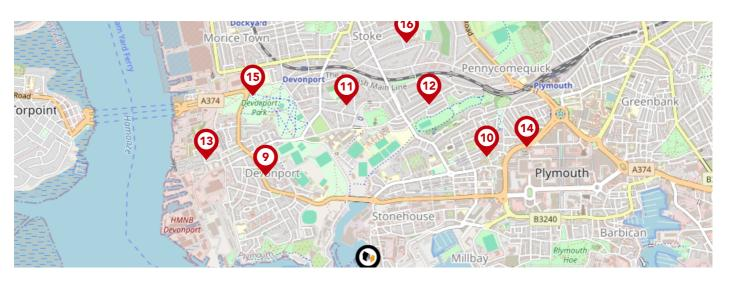




		Nursery	Primary	Secondary	College	Private
1	St George's CofE Primary Academy Ofsted Rating: Good Pupils: 90 Distance:0.2		✓			
2	High Street Primary Academy Ofsted Rating: Good Pupils: 140 Distance: 0.41		✓			
3	Millbay Academy Ofsted Rating: Good Pupils: 545 Distance: 0.49		✓	✓		
4	Devonport High School for Boys Ofsted Rating: Good Pupils: 1231 Distance:0.6			\checkmark		
5	City College Plymouth Ofsted Rating: Good Pupils:0 Distance:0.62			\checkmark		
6	Mount Wise Community Primary School Ofsted Rating: Good Pupils: 268 Distance: 0.63		✓			
7	St Andrew's Cof E VA Primary School Ofsted Rating: Good Pupils: 208 Distance: 0.65		\checkmark			
8	St Peter's CofE Primary School Ofsted Rating: Good Pupils: 154 Distance: 0.67		▽			

Area **Schools**



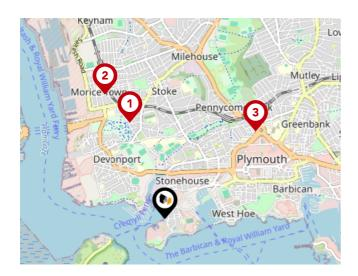


		Nursery	Primary	Secondary	College	Private
9	St Joseph's Catholic Primary School Ofsted Rating: Good Pupils: 206 Distance:0.68		✓			
10	The Cathedral School of St Mary Ofsted Rating: Requires improvement Pupils: 109 Distance:0.8		$\overline{\checkmark}$			
11)	Stoke Damerel Primary Academy Ofsted Rating: Good Pupils: 400 Distance:0.82		\checkmark			
12	Stuart Road Primary Academy Ofsted Rating: Good Pupils: 189 Distance:0.86		\checkmark			
13	Marlborough Primary Academy Ofsted Rating: Good Pupils: 111 Distance:0.94		\checkmark			
14	Pilgrim Primary Academy Ofsted Rating: Outstanding Pupils: 390 Distance: 0.97		▽			
15	UTC Plymouth Ofsted Rating: Good Pupils: 551 Distance:1.01			\checkmark		
16	Scott Medical and Healthcare College Ofsted Rating: Good Pupils: 233 Distance:1.12			\checkmark		

Area

Transport (National)





National Rail Stations

Pin	Name	Distance
1	Devonport Rail Station	0.97 miles
2	Dockyard (Plymouth) Rail Station	1.3 miles
3	Plymouth Rail Station	1.19 miles



Trunk Roads/Motorways

Pin	Name	Distance
1	M5 J31	35.86 miles
2	M5 J30	39 miles
3	M5 J29	39.78 miles
4	M5 J28	48.43 miles



Airports/Helipads

Pin	Name	Distance
1	Glenholt	4.59 miles
2	Exeter Airport	41.43 miles
3	St Mawgan	37.55 miles
4	Joppa	69 miles



Area

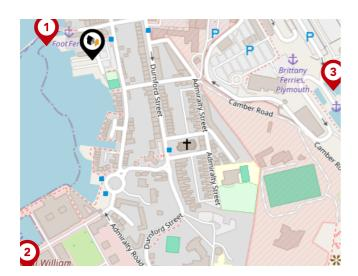
Transport (Local)





Bus Stops/Stations

Pin	Name	Distance
1	Cremyll Street	0.02 miles
2	Stonehall Flats	0.1 miles
3	Admiralty Street	0.07 miles
4	Royal William Yard	0.16 miles
5	St Paul's Church	0.15 miles



Ferry Terminals

Pin	Name	Distance
1	Plymouth Stonehouse Ferry Terminal	0.06 miles
2	Royal William Yard Ferry Landing	0.26 miles
3	Plymouth Ferry Terminal	0.29 miles



Agent **Disclaimer**



Important - Please Read

These particulars do not constitute any part of an offer or contract. All statements in these details are made without liability on the part of Lang Town & Country or the seller.

They should not be relied upon as a statement or representation of fact and, although believed to be correct, are not guaranteed and form no part of an offer or contract. Any intending buyers must satisfy themselves as to their correctness.

Please note that all appliances and heating systems are not tested by Lang Town & Country and therefore no warranties can be given as to their good working order.



Lang Town & Country **Data Quality**

We are committed to comprehensive property data being made available upfront to make the home buying and selling process quicker, easier and cheaper. This is why we have partnered with Sprift, the UK's leading supplier of property-specific data.



Contains public sector information licensed under the Open Government License v3.0

The information contained within this report is for general information purposes only and to act as a guide to the best way to market your property for the asking price.

Sprift Technologies Ltd aggregate this data from a wide variety of sources and while we endeavour to keep the information up to date and correct, we make no representations or warranties of any kind, express or implied, about the completeness, accuracy, reliability, of the information or related graphics contained within this report for any purpose.

Any reliance you place on such information is therefore strictly at your own risk. In no event will we be liable for any loss or damage including without limitation, indirect or consequential loss or damage, or any loss or damage whatsoever arising from loss of data or profits arising out of, or in connection with, the use of this report.



Lang Town & Country

6 The Broadway Plymstock Plymouth PL9 7AU

01752 456000

Natalie@langtownandcountry.com www.langtownandcountry.com





















